# Fulfilling The Olmsted Vision: Connecting the South Mountain Reservation to

the East Coast Greenway

RAHWAY RIVER WATERSHED ASSOCIATION

Laura Pangallozzi, Maplewood Bob McIntosh, Springfield Vic Benes, Millburn Marian Glenn, Seton Hall University

### The Olmsted vision: Essex and Union County park systems\*

- Olmsted and Vaux, while designing and supervising the installation of Central Park, visit Newark in 1867
- Draw up a plan for a park in central Newark that included
  - a park along the now defunct Morris Canal
  - and parkways, similar to those along Commonwealth Avenue in Boston, connecting the waterway park to the surrounding neighborhoods, never built
- The Olmsted plan becomes Branch Brook Park along the canal, eventually listed on the National Register of Historic Places

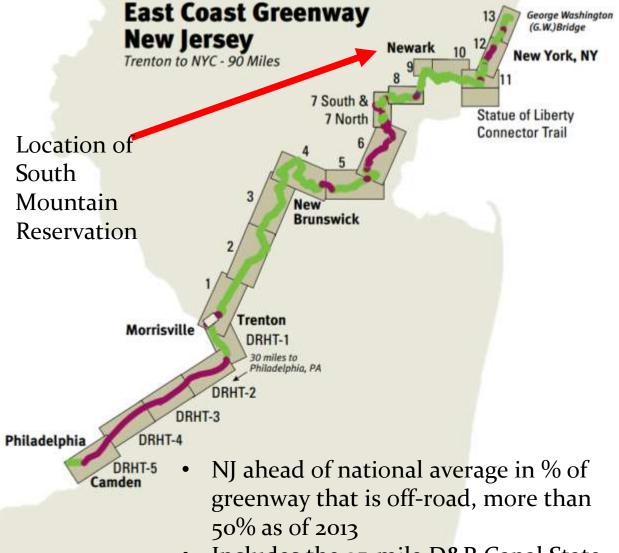
### The Olmsted vision: Essex and Union County park systems

- Branch Brook Park typical of the way parks develop in Essex and Union counties
  - After substantial settlement already underway
  - Often a long time after original plans made: Branch Brook finished more than 50 years after Olmsted visit
  - Along waterways because of rights of public access to waterways under common law
- Essex and Union County park systems develop under the guidance of the Olmsted Brothers firm, run by Olmsted's heirs
  - Firm hired to develop Essex County park system in <u>1898</u> and the Union County system in the <u>1920s</u>
  - Firm continues supervising development of the Union County parks into the 1940s and the Essex County parks until the 1950s
- Linking the Essex and Union County parks systems proposed by the Olmsted Brothers in 1921, running along the bed of the Elizabeth River and then the Rahway River

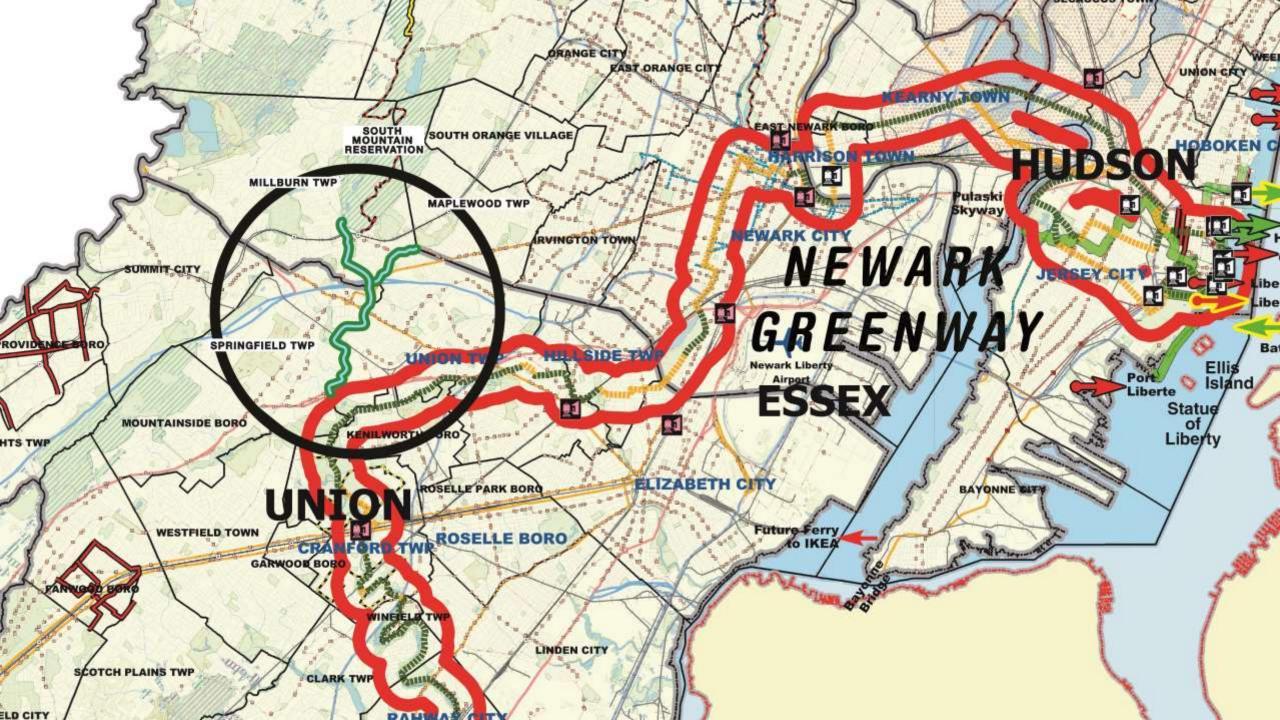
#### What is the East Coast Greenway?

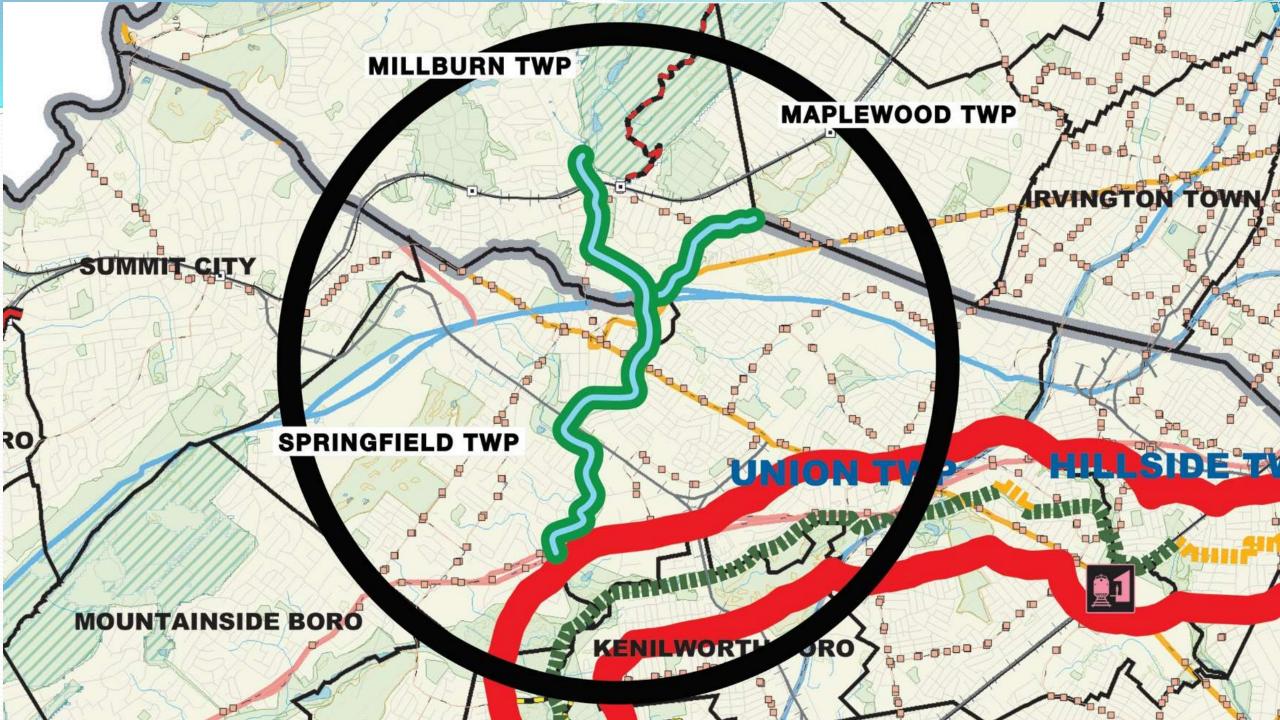
- Its recent installation along parts of the Rahway River revives the early 20<sup>th</sup> century idea of linking the Essex and Union County park systems
- A city to city trail network running from Key West to Canada that spans
   15 states
- Accommodates pedestrians, wheelchair users, cyclists, skaters, skiers, and equestrians
- The East Coast Greenway Alliance (ECGA) describes the greenway as the "urban version of the legendary Appalachian Trail"
- Partly completed: As of 2013, 29% of the route is off-road; ECGA's goal is 100%





- Includes the 35-mile D&R Canal State Park that runs from Trenton to New Brunswick
- The ECG in NJ tends to follow rivers
- Our proposal extends this tendency









## How does the Rahway River Watershed Association propose to link the South Mountain Reservation and the East Coast Greenway?

- By creating and/or linking linear parks along the Rahway River and tributaries to the river
- Route through
  - Springfield
  - Union
  - Millburn
  - Maplewood
- Description of these routes in following parts of our presentation

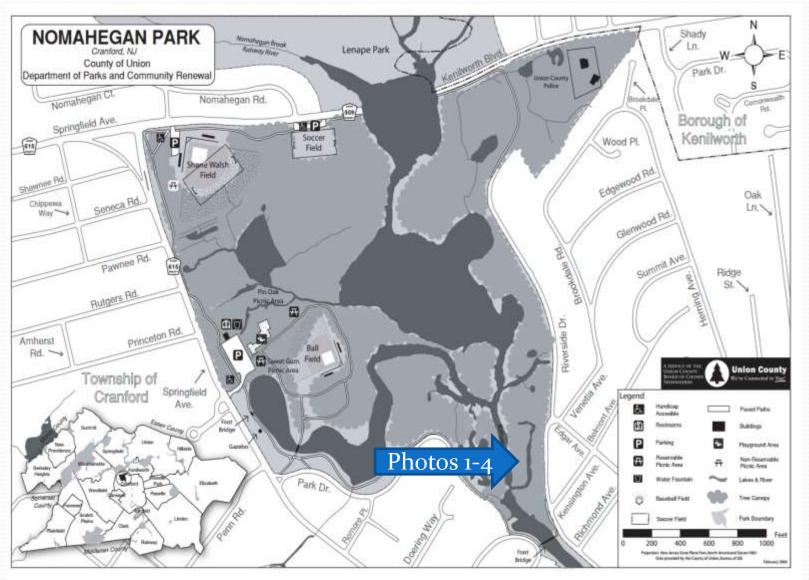
# The East Coast Greenway and environs on the Rahway River in Union County Parks: An introduction to and inspiration for modern riparian greenways

Nomahegan Park
Cranford, New Jersey
Lenape Park
Springfield, New Jersey





#### The East Coast Greenway In Nomahegan Park



#### East Coast Greenway trail marker in Nomahegan Park



## Rahway River facing upstream from the Nomahegan Park bridge



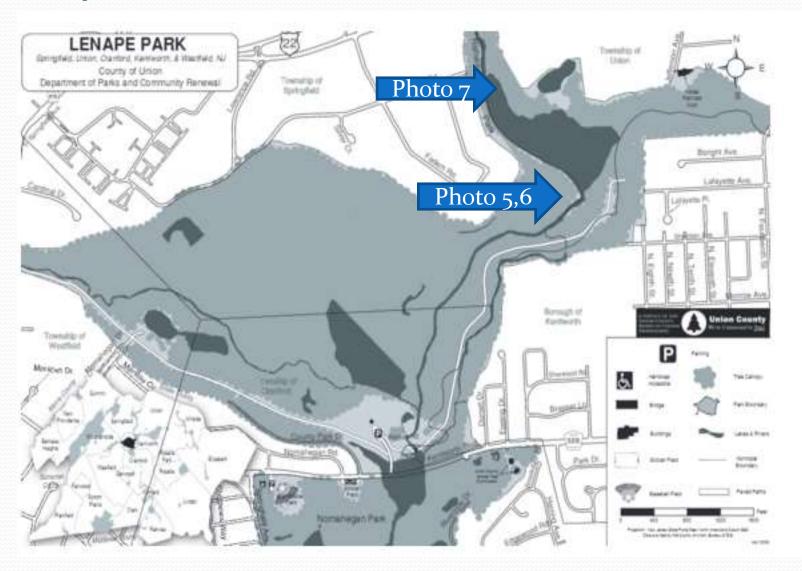
## The Nomahegan Park bridge with riverside residential development beside the park



## Recent modifications to riverside homes after Storm Irene flooding



#### Lenape Park: Flood control + recreation



#### Lenape Park from Fadem Road



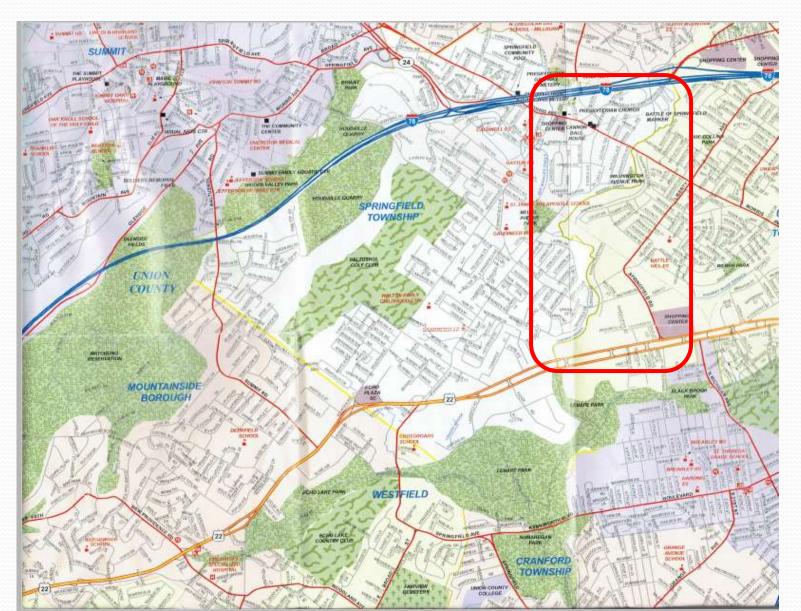
#### The pump on Fadem Road in action



#### New construction on the west side of the Rahway River



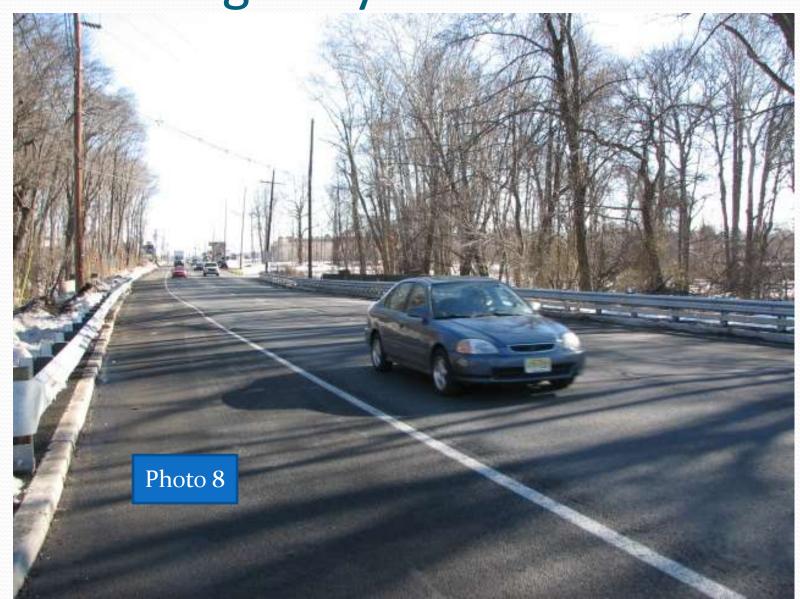
#### The Springfield/Union study area



#### A challenge: The US Route 22 Crossing



Highway barrier



Route 22 view facing downstream



#### Small playground on Smithfield Road



#### The river downstream of the Milltown Road

bridge



## The middle river in Springfield: Potentially easy going



#### Another municipal park along the route



#### The Meisel Park Area-1



#### The Meisel Park Area-2



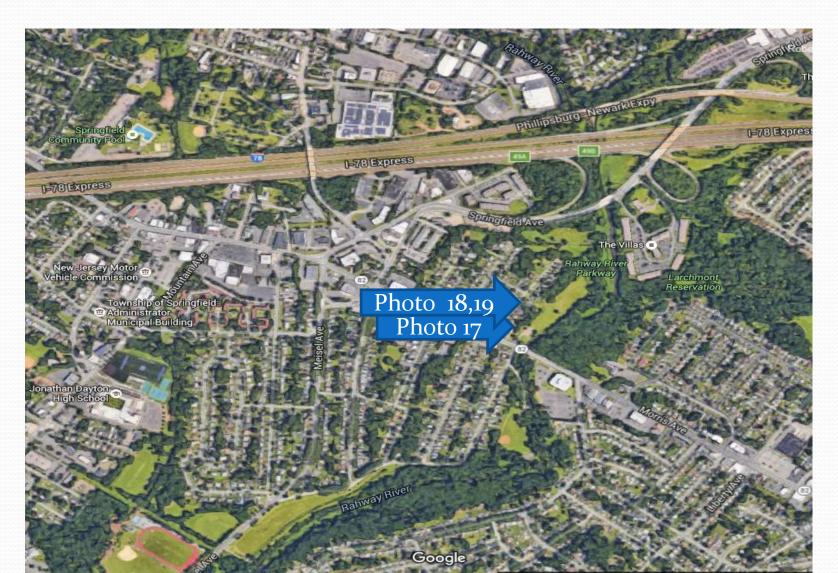
#### Meisel Park Area-3



#### Meisel Park Area-4




#### To Interstate 78 and a major barrier



#### Rahway River Parkway: A continuing historical theme



#### Morris Avenue-1



#### Morris Avenue-2



# Limited access to the main stem, But a tributary is an alternative



#### Larchmont Park access to the river



# Carol Park



Photo 21

# Springfield Avenue and Interstate Route 78: The last barrier to the trailway in the Springfield/Union study area



## Detail of the Springfield Avenue overpass



#### Summary

- The presentation provides an exploratory narrative of the feasibility for a riparian greenway along the Springfield /Union section of the Rahway River.
- The initial conclusion is favorable due largely to the inheritance from the Olmstead vision of connecting the Essex and Union County Parks.

### NJ Land Conservation 2016 RALLY

Greenways through THE URBAN JUNGLE

PROBLEM: Connect the South Mountain Reservation to the Rahway River "Parkway" at the confluence of the E & W branches

#### IS A WEST BRANCH GREENWAY FEASIBLE?

IS IT A GOOD IDEA?

HOW DO WE GO ABOUT IT?

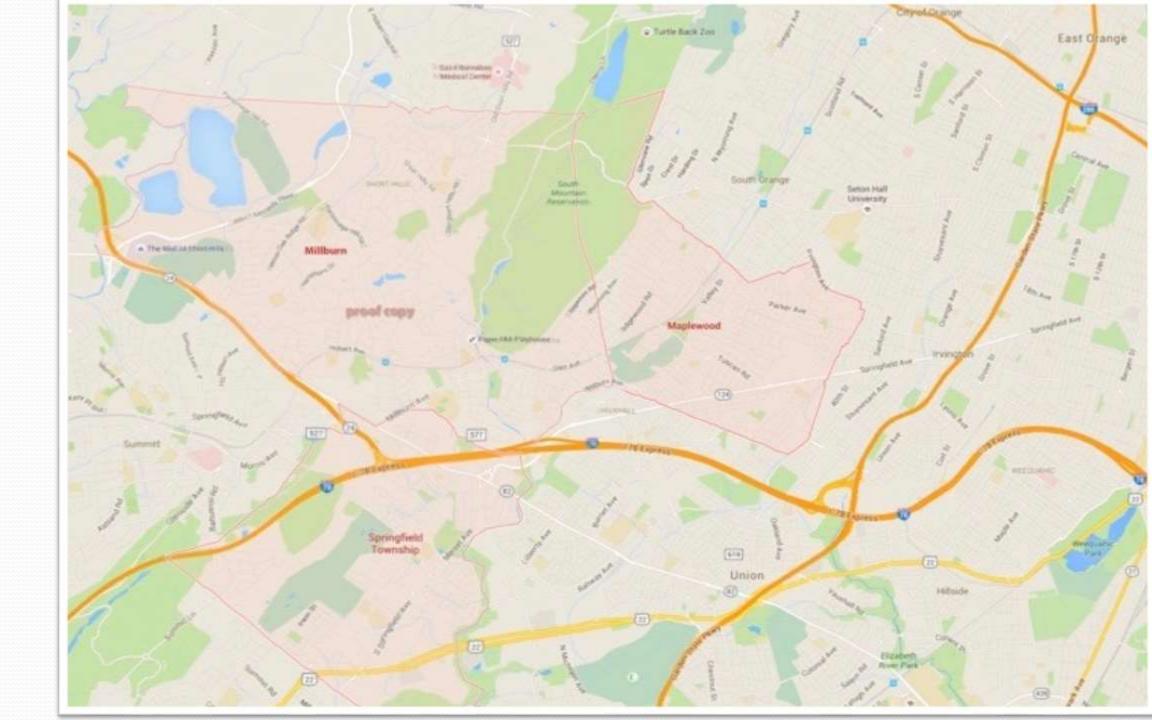
WHAT ARE THE MAIN OBSTACLES?


#### **BASIC TASKS**


- GETTING PUBLIC SUPPORT
- ORGANIZING GREENWAY RIPARIAN BUFFERS
- NEGOTIATING SALES AND EASEMENTS
- ROUTING A TRAIL PAST DEVELOPED AREAS
- CLEARING THE ROUTE
- MAPPING THE WAY

#### Some of the complex issues

- JURISDICTIONS: STATE, COUNTY, TOWNSHIP
- LEGAL QUESTIONS
- PUBLIC OR PRIVATE GOOD?
- MULTIPLICITY OF STAKEHOLDERS
- ROLES OF NJDEP AND USACE
- COOPERATION OF LOCAL GOVERNMENTS
- DOWNTOWN REDEVELOPMENT

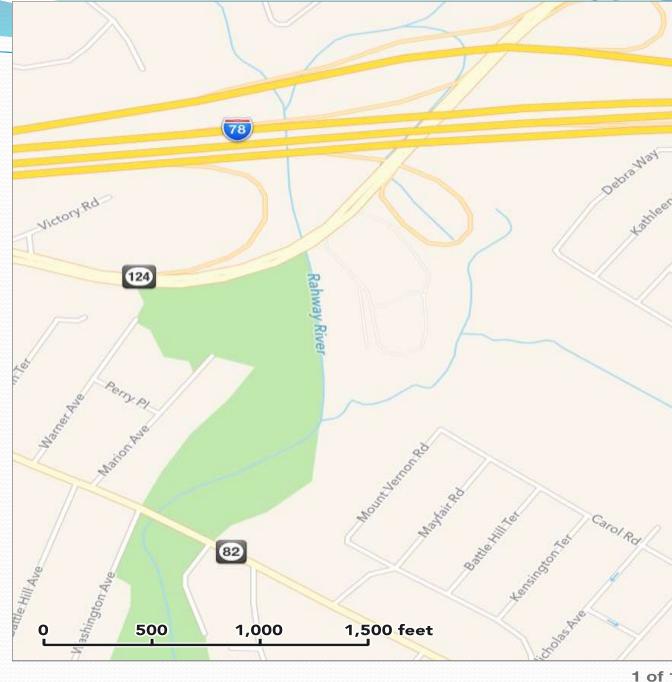






#### **LEAD-UP TO** THE CONFLUENCE FROM SOUTH-WEST

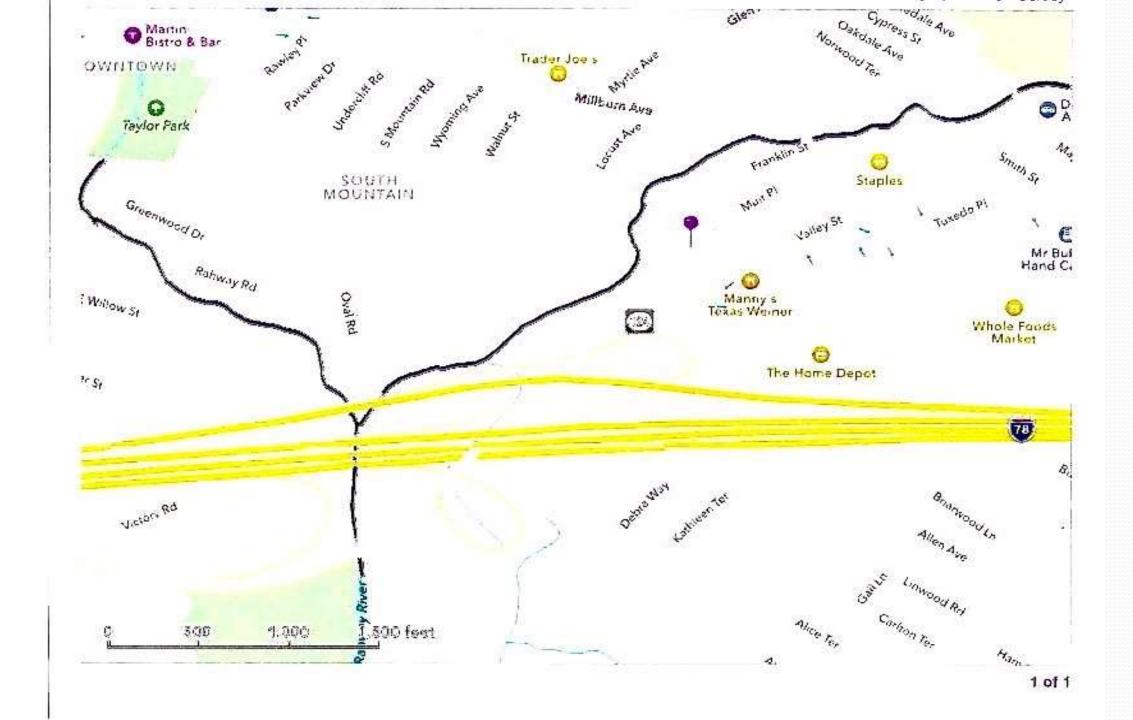
Green part is the "Rahway River Parkway"



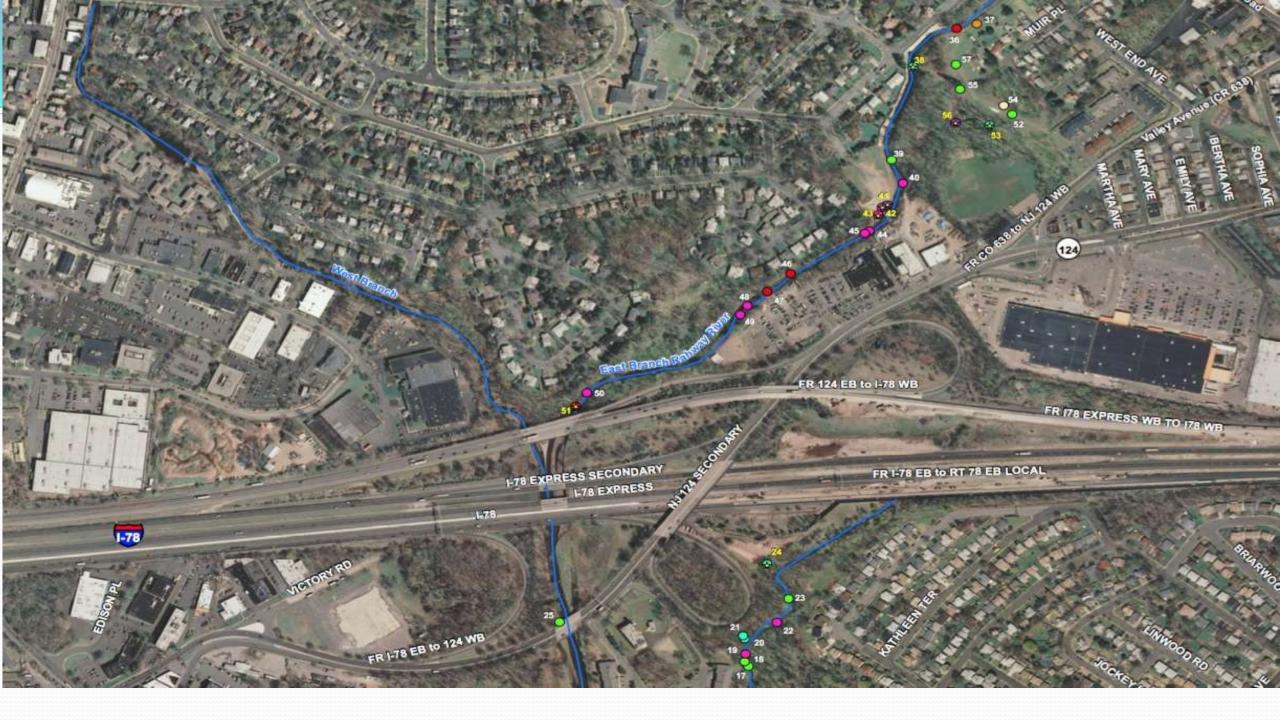
- THERE ARE TWO NATURAL ROUTES
  - 1. UP THE WEST BRANCH VIA MILLBURN

AND/OR

2. UP THE EAST BRANCH THROUGH MAPLEWOOD







## West branch: I-78 confluence to

Paper Mill Playhouse










THERE IS
NOT
ALWAYS
SPACE.

EASEMENT ANYONE?











Old dam and millpond at Lakeside Village apartments





Possible escape spot to avoid development at river's edge leads to **Taylor Park** several blocks away.



- FROM HERE TWO ROUTES ARE POSSIBLE
  - A MAJOR EFFORT ALONG THE RIVER THROUGH DOWNTOWN MILLBURN OR
  - •AN EASIER WAY REACHING TAYLOR PARK VIA STREETS, & THEN TWO SHORT BLOCKS E OF DOWNTOWN TO SOUTH MTN. RESERVATION



AFTER THE **LAKESIDE VILLAGE** APTS. THE **RIVER TURNS EAST AND GETTING THROUGH GETS HARD** 







RIDGEWOOD **AVENUE** BRIDGE, TAYLOR PARK, **AND** SOUTH MOUNTAIN **AHEAD** 





**HOMES AND BUSINESSES NEAR THE RIVER IMPEDE GREENWAY PASSAGE TO** THE PARK

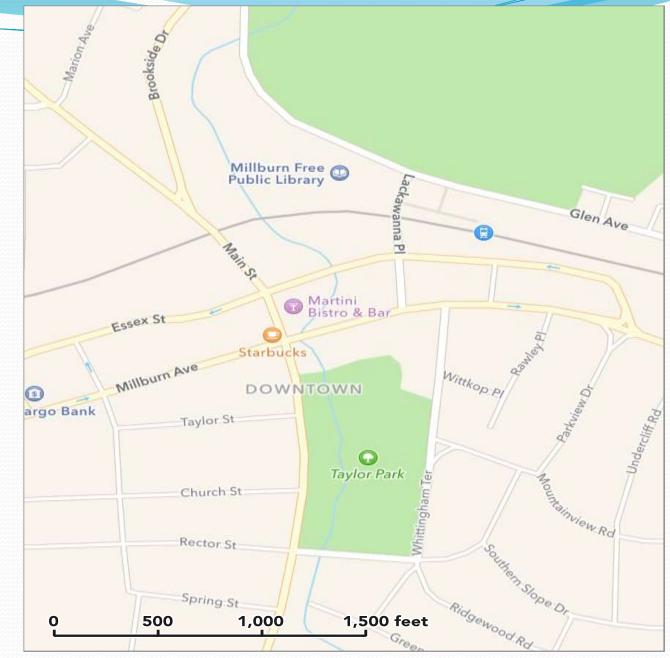
South
Mountain
Reservation
rises
at right

Millburn downtown ahead






**DOWNTOWN** MILLBURN issues: Flooding, pedestrian safety, Pedestrian space, outdoor dining, redevelopment, & "river walk"



**VIEW OF MILLBURN AVENUE** BRIDGE **FROM NEAR** THE RAIN **GARDEN IN TAYLOR PARK** 



Looking under the notorious "Futter's Bridge"

The flow passage is 33' wide at top, and 7' high in the middle





Start of the s-curve in the Millburn "gorge"

View is downstream

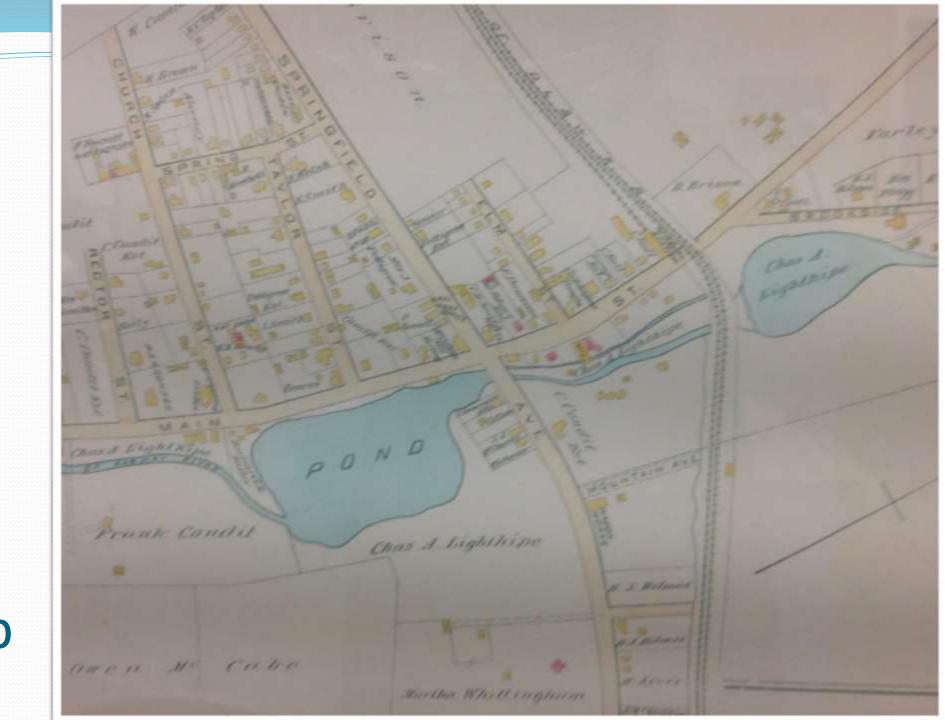
View upstream to the **Essex Street** bridge. Together, the choke points in downtown create a jump of 15' In the **FEMA** flood profile





**IMPOUNDED BY** THE CHOKE **POINTS** DOWNSTREAM, THE CREST OF **IRENE'S FLOOD WATERS FILLED** THIS TROUGH **AND INTO BUSINESSES DOWNTOWN** 

1895 map shows mill ponds and races where downtown Millburn has grown up



- •SHALL MILBURN ADOPT A HOLISTIC DOWNTOWN REDEVELOPMENT PLAN TO ADDRESS ITS PROBLEMS, INCLUDING
- •BUYOUTS AND EMINENT DOMAIN,
  OR
- •JUST PUTTER ALONG ON SPOT FIXES?



ON PAST THE RAILROAD BRIDGE









**FOOT BRIDGES CAN FACILITATE** CONNECTING **TRAIL SEGMENTS** 

### VIEW N-E AT FOOT BRIDGE

SOUTH
MOUNTAIN
RESERVATION
LOOMS
ON RIGHT





LOOKING
UPSTREAM
FROM
FOOT BRIDGE

SOCCER FIELD ON RIGHT


### LOOKING DOWNSTREAM

THERE ARE MIDDLE SCHOOL PLAYING FIELDS ON BOTH SIDES OF THE WEST BRANCH

IS THERE ROOM FOR A PATH ON THE OPPOSITE BANK?



THE
PAPER MILL
PLAYHOUSE
IS IN SIGHT



A FOOT BRIDGE **IN THIS AREA WOULD BE A REAL ASSET TO PATRONS COMING FROM DOWNTOWN MILLBURN** 



Greenway enters South Mountain Reservation at the Glen Avenue bridge



## •NOW BACK TO THE END RUN AROUND THE ENCUMBRANCES OF DOWNTOWN MILLBURN

START AT DEAD END ROAD ACROSS FROM LAKESIDE VILLAGE APTS.

PERHAPS A
FOOT BRIDGE
IS NEEDED



**PANNING** RIGHT, **SCOOT ALONG SOME QUIET STREETS** 

**TURN LEFT** 





THEN RIGHT TAYLOR PARK
BEGINS
ACROSS THE
STREET
(UPPER LEFT)



PAST THE POND AND COMMUNITY CENTER

WHITE FOOT
BRIDGE IN
BACKGROUND
IS A
SIGNIFICANT
CHOKE POINT
FOR
FLOODING



ON TO THE ROSE **GARDEN** IN N-E **CORNER** OF **TAYLOR PARK** 



CROSS
MILLBURN AVE.
TO REACH
LACKAWANNA
PLACE

SOUTH MTN. LOOMS AHEAD RIGHT



# A SHORT BLOCK ON LACKAWANNA PLACE





CROSS ESSEX
ST. TO GO
UNDER
THE
RAILROAD



**BEYOND THE RAILROAD** BRIDGE, WE **ARE NEAR THE RESERVATION** 

**LOCUST GROVE ENTRANCE** TO SO. MTN. **RESERVATION** AT GLEN AVE.



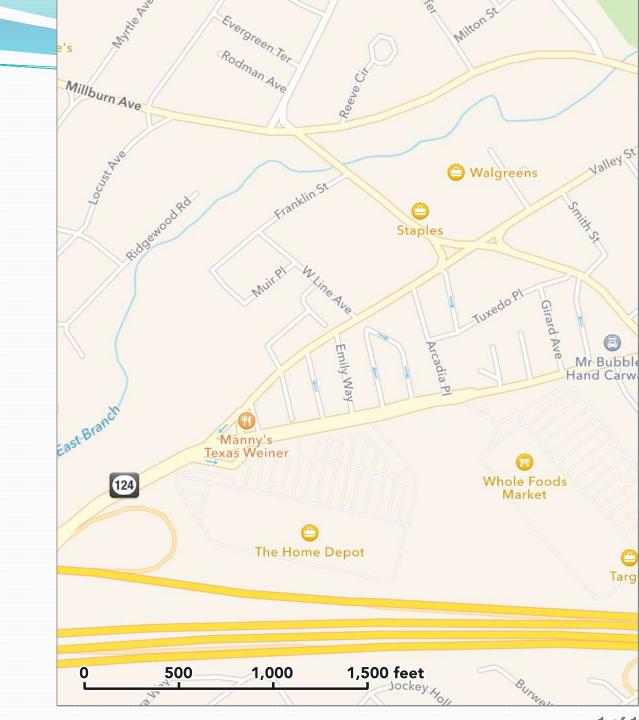
- IS AN EAST BRANCH GREENWAY FEASIBLE?
- •IS IT GOOD IDEA?
- WHICH WAY CAN IT RUN?
- •WHAT IS IN THE WAY?
- •WHERE SHOULD IT END UP?
- •DO WE WANT/NEED BOTH GREENWAYS?

#### COMMENTS

•WEST BRANCH ROUTE IS HEAVILY ENCUMBERED BY DEVELOPMENT AS IT TRIES TO GET THROUGH MILLBURN

• EAST BRANCH ROUTE HAS LESS SEVERE DEVELPOMENT ISSUES, BUT IS TWICE AS LONG

**EAST BRANCH RUNNING BETWEEN UNION & MILLBURN** TOWNSHIPS, PAST **VAUXHALL BRIDGE TO MAPLEWOOD COUNTRY CLUB** 




START OF EAST BRANCH ROUTE AT THE RT. 124 OVERPASS

HOW DO YOU PUT A TRAIL THROUGH HERE?







PAN RIGHT TO SHOW **HIGH BERM** PROTECTING THE **HOUSES OF THE** "SOUTH MOUNTAIN" RESIDENTIAL AREA


IS THERE ROOM FOR A GREENWAY?



**VIEW UPSTREAM** FROM THE HIGH **BERM** 




VIEW
DOWNSTREAM
FROM THE
HIGH BERM



MAPLECREST FORD
OCCUPIES ~100 YDS.
OF THE EAST BANK IN
UNION TOWNSHIP






**BELIEVE IT** OR NOT, THE HOUSES **ARE ON THE OTHER** SIDE OF THE **RIVER** 

THE "JOINT MEETING"
SANITARY PIPE CROSSING
AT MARTINE DONOFRIO'S
PARK ON GILBERT PLACE
IN MILLBURN

COULD A PEDESTRIAN BRIDGE HIDE THIS?





**DUE TO CHANGES IN** RIVER'S COURSE, **MILLBURN** HAS LAND **ON THE EAST BANK** 

**MILLBURN FOREST AREA ON EAST BANK OF EAST** BRANCH, **DESIGNATED** AS "GREEN ACRES" **LAND** 



• CAN THE PUBLIC RECLAIM THE RIVER BANK AND END ITS INAPPROPRIATE COMMERCIAL USE?

• CAN THE FLOOD PLAIN BE BROADENED HERE?

•WILL UNION AND MILLBURN TOWNSHIPS COOPERATE TO INSTALL A GREENWAY?



UGLY STONE AND
CONCRETE
"ARMOR" ON BANK
ACROSS FROM
MILLBURN FOREST
AREA

WALL IS TOO LOW
TO HALT OVERFLOW
FLOODING FROM THE
NARROW CHANNEL

DOWNSTREAM
FROM
VAUXHALL
BRIDGE

LEFT BANK IS
PRIVATE LAND,
RIGHT BANK IS
PUBLIC
(MILLBURN
TOWNSHIP)





VIEW
UPSTREAM AT
VAUXHALL
BRIDGE

RIVER HEMMED
IN BY PARKING
LOTS &
COMMERCIAL
BUILDINGS

THIS OLD
ISLAND LOOKS
PROMISING.

MAYBE SOME FOOT BRIDGES ...



VIEW
DOWNSTREAM
FROM WEST END
OF MILLBURN
AVENUE BRIDGE

POSSIBLE ROUTE
ON THE
OPPOSITE
BANK?



AT THE **MILLBURN AVENUE** BRIDGE, LOOKING **UPSTREAM TOWARD GOLF COURSE** 





BEHIND O'REILLY'S PUB MAPLEWOOD COUNTRY CLUB

WOULD THE
CLUB ALLOW
PASSAGE BY
THE
GREENWAY?



# Challenges and Opportunities

- Highway crossings at three points
- Riverside residences and businesses
- Multiple municipalities in two counties
- Historic vision of Olmsted's Rahway River Parkway
- Flood mitigation combined with recreation and conservation

# Greenway Plans Galore How to get them off the shelf

- 1990 NJCF + Audubon, "Greenways to the Arthur Kill"
  - Identified wildlife habitats to be preserved
- 2007 Village of South Orange, "East Branch of the Rahway River Master Plan"
   \$1 M from DOT
- 2009 Bloustein School studio course, "Rahway River Greenway Plan"
- 2012 Maplewood Greenway Taskforce, "Reclaiming the River"

WHICH STAKEHOLDERS ARE KEY TO MOVING THESE PLANS FORWARD?

### STAKEHOLDERS

Riverside residents and businesses

Army Corps of Engineers, DEP

Municipal and County

Green Teams

**Open Space Committees** 


**Environmental Commissions** 

**Historic Preservation Commission** 

Scouts, Fishers, Boaters

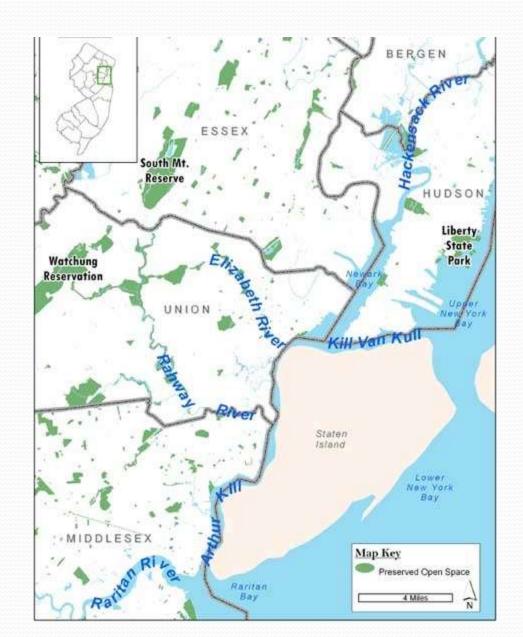
Hikers, Bicyclists

Others?



# discussion





# Mission/Vision/Reality

- There is a social/political context in which goals like ours need to be accomplished.
- Academic talking points, like we are engaged in today, are necessary, but something else is needed to achieve the goals: a reality check.
- Especially in light of recent political events, not just in presidential politics, but internationally, in the Arab spring for example, it has become increasingly apparent that the only effective way to make change is by creating a cause, largely through social media.